

Contents

Introduction	3
Priority Route Maps	3
Winton Shire Council	
Winton (Map 1)	4
Livingstone Shire Council	
Farnborough (Map 2)	5
Emu Park (Map 3)	6
Yeppoon (Map 4)	7
Boulia Shire Council	
Boulia (Map 5)	8
Longreach Regional Council	
Longreach (Map 6)	9
Barcaldine Regional Council	
Aramac (Map 7)	10
Barcaldine (Map 8)	11
Alpha (Map 9)	12
Rockhampton Regional Council	
Rockhampton North (Map 10)	13
Rockhampton (Map 11)	14
Rockhampton South (Map 12)	15
Gracemere (Map 13)	16
Mount Morgan/Bouldercombe (Map 14)	17
Gladstone Regional Council	
Yarwun (Map 15)	18
Gladstone (Map 16)	19
Boyne Island/Tannum Sands (Map 17)	20
Burua (Map 18)	21
Calliope (Map 19)	22
Agnes Water (Map 20)	23
Central Highlands Regional Council	
Capella (Map 21)	24
Emerald (Map 22)	25
Blackwater (Map 23)	26
Springsure (Map 24)	27
Rolleston (Map 25)	28

Woorabinda Aboriginal Shire Council	
Woorabinda (Map 26)	29
Blackall–Tambo Regional Council	
Blackall (Map 27)	30
Tambo (Map 28)	31
Banana Shire Council	
Biloela (Map 29)	32
Moura (Map 30)	33
Theodore (Map 31)	34
Taroom (Map 32)	35



Translating and interpreting assistance: The Queensland Government is committed to providing accessible services to Queenslanders from all cultural and linguistic backgrounds. If you have difficulty understanding this publication and need a translator, please call the Translating and Interpreting Service (TIS National) on 13 14 50 and ask them to telephone the Queensland Department of Transport and Main Roads on 13 74 68.



Copyright: This publication is protected by the Copyright Act 1968. © State of Queensland, 2021.

License: The material in this work is licensed by the Department of Transport and Main Roads under a Creative Commons Attribution 4.0 International licence (CC BY 4.0), with the exception of:

- the Queensland Coat of Arms
- this department's logo

- any third party material, and
- any material protected by a trademark.

More information on the CC BY licence is set out as follows:

 Creative Commons website www.creativecommons.org Attribution 4.0 international (CC BY 4.0) https://creativecommons.org/licenses/by/4.0/

Attribution: The CC BY licence is a standard form licence agreement that allows you to copy and redistribute the material in any medium or format, as well as remix, transform, and build upon the material, on the condition that you provide a link to the licence, you indicate if changes were made, and you attribute the material as follows:

© State of Queensland (Department of Transport and Main Roads), *Priority Route Maps, Central Queensland, Addendum to Principle Cycle Network Plan,* 2021, is licensed under CC BY 4.0.

Enquiries about the use of any material in this publication can be sent to the department at: copyright@tmr.qov.au.

Disclaimer: While every care has been taken in preparing this publication, to the extent permitted by law, the State of Queensland accepts no responsibility and disclaims all liability (including without limitation, liability in negligence) for all expenses, losses (including direct and indirect loss), damages and costs incurred as a result of decisions or actions taken as a result of any data, information, statement or advice, expressed or implied, contained within. To the best of our knowledge, the content was correct at the time of publishing.

1 Introduction

The Priority Route Maps are an addendum to the *Central Queensland Principal Cycle Network Plan*. The plan shows the core routes needed to get more people cycling, more often. Routes shown are indicative. The plan is intended to support, guide and inform the planning, design and construction of the transport network. Priority Route Maps identify the delivery priority state and local governments have assigned to principal routes in each local government area.

1.1 Role of Priority Route Maps

The Priority Route Maps guide state and local government investment to deliver the principal cycle network.

The Priority Route Maps assist agencies to identify and use a range of mechanisms to deliver the principal cycle network such as state and local government capital works programs, road resealing and other maintenance programs. The maps also guide assessment of Queensland Government Cycle Network Local Government Grants program applications.

The maps do not impact implementation of the Department of Transport and Main Roads' *Cycling Infrastructure Policy*. Department-funded projects on principal routes must explicitly provide cycling infrastructure within the project's scope, regardless of delivery priority reflected on the maps.

1.2 Update of Priority Route Maps

In 2017, the Priority Route Maps were published, to be updated every two years. In 2019, the department collaborated with local government to update the maps to reflect current delivery priorities. Principal routes were identified as:

- Priority A (focus of delivery in the next 10 years)
- Priority B (for delivery in the next 10 to 15 years)
- Priority C (for delivery in the next 15 to 20 years)
- Priority D (for delivery in the next 20 years or more)
- Existing (as reported by local road authority).

Routes identified as Priority A, B, C, or D may have existing cycling infrastructure on them. The priority reflects that the road authority may intend to undertake further planning, design and/ or construction on the route such as an upgrade of the existing infrastructure or filling missing links.

Routes reported by the road authority as Existing have not been verified on ground. The existing cycling infrastructure has not been reported or confirmed. The Priority Route Maps should therefore not be used for navigation or trip planning purposes.

The priority given to each route was informed by consultation with local government and the Department of Transport and Main Roads regional officers. Prioritisation considered safety, demand, land use and network connectivity data, along with planning, feasibility and opportunities. Consultation with cycling and other stakeholders will occur as part of future detailed investigations of the principal routes.

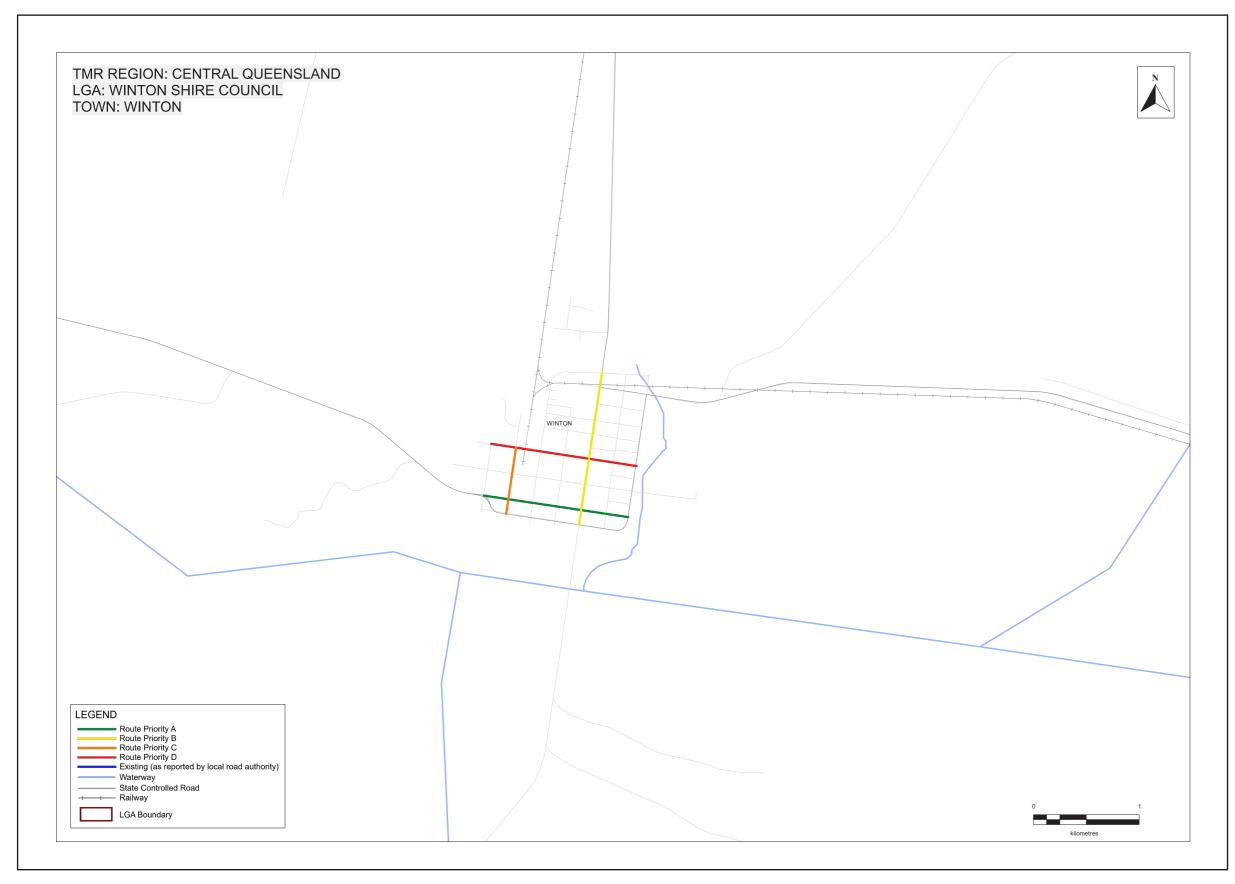
1.3 Endorsement and review

The Priority Route Maps have been endorsed by all local governments covered and by the Department of Transport and Main Roads. The maps will be regularly reviewed to track delivery and respond to changing circumstances such as changes in demand, priority and funding availability.

2 Priority Route Maps

This section presents the Priority Route Maps by local government area.

Winton Shire Council – Winton



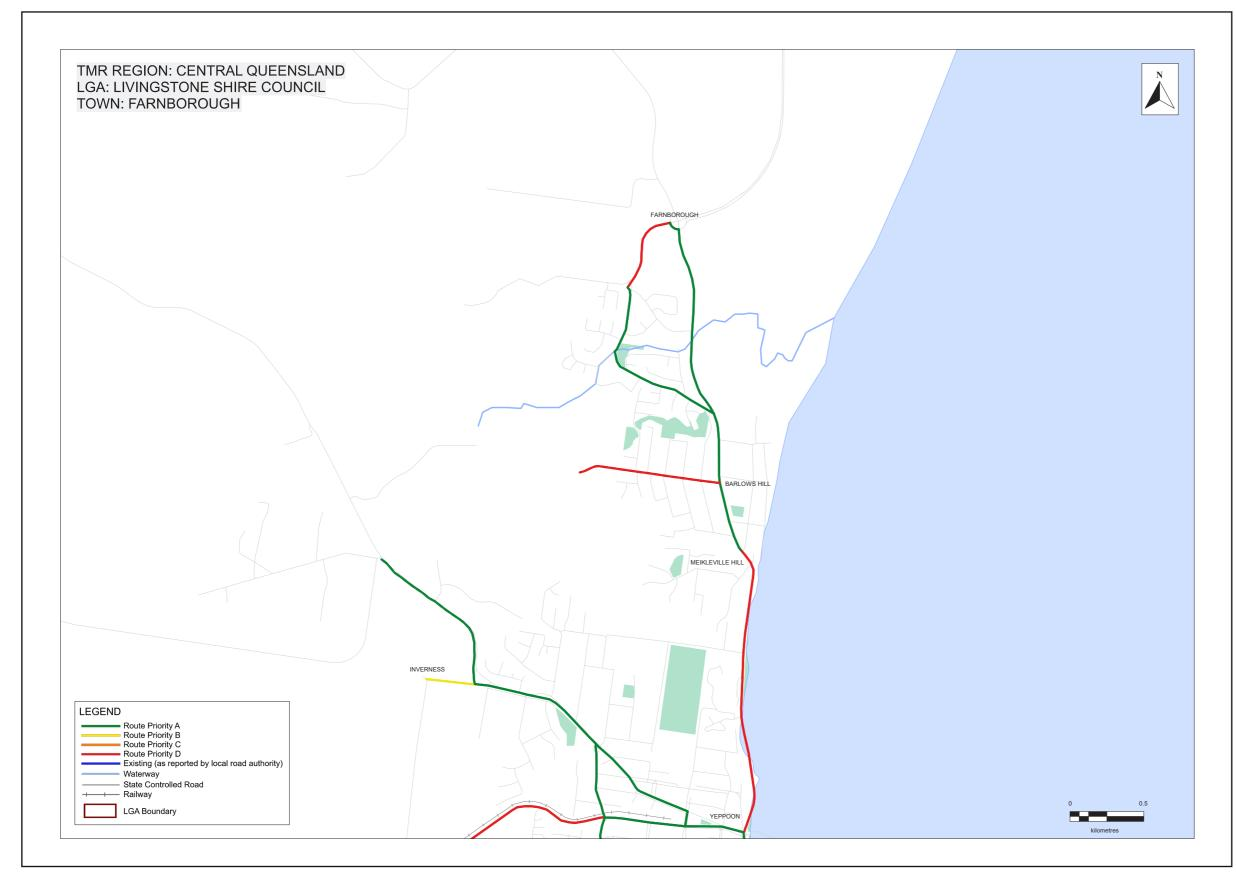
Priority Route Map 1

Central Queensland Principal Cycle Network

The routes shown are indicative and exist to guide further planning that will determine the precise routes and design of cycle facilities.



Livingstone Shire Council – Farnborough



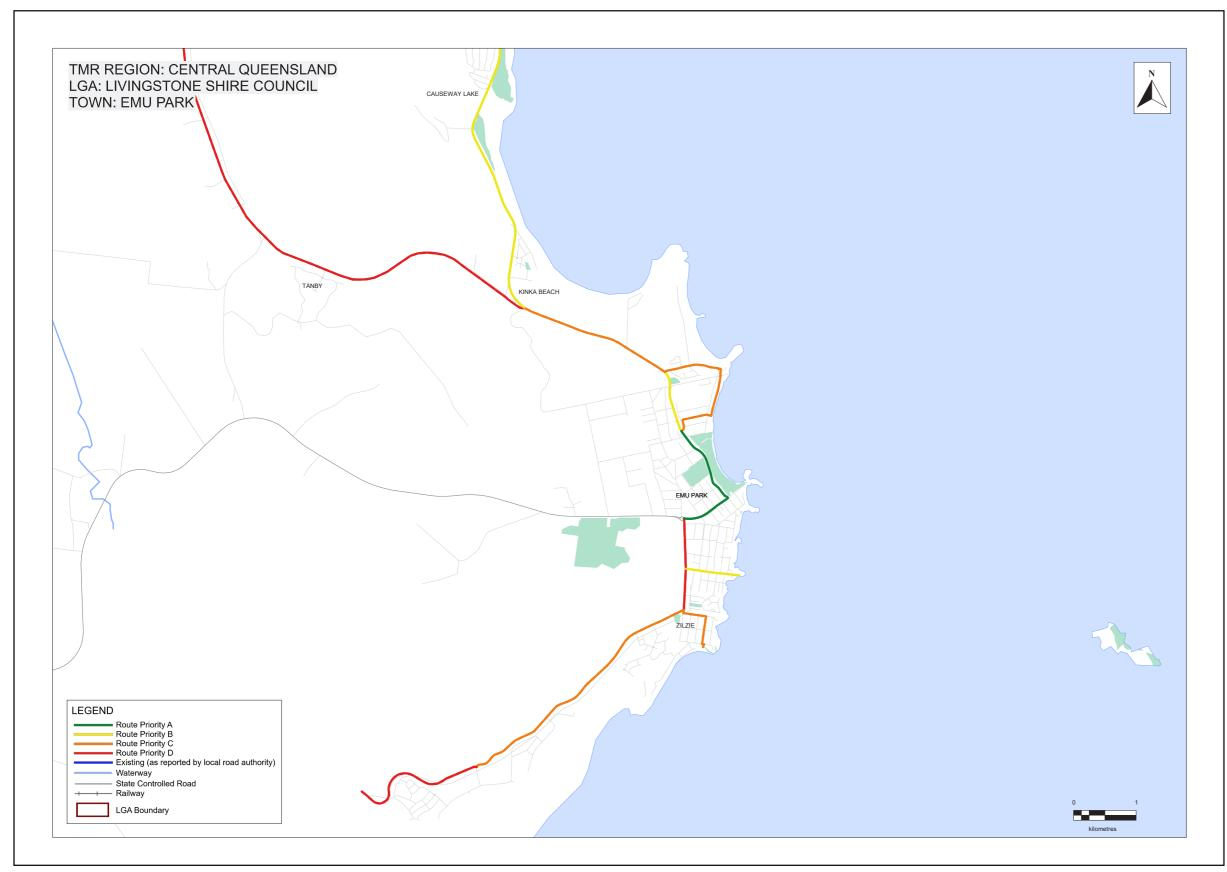
Priority Route Map 2

Central Queensland Principal Cycle Network

The routes shown are indicative and exist to guide further planning that will determine the precise routes and design of cycle facilities.



Livingstone Shire Council – Emu Park



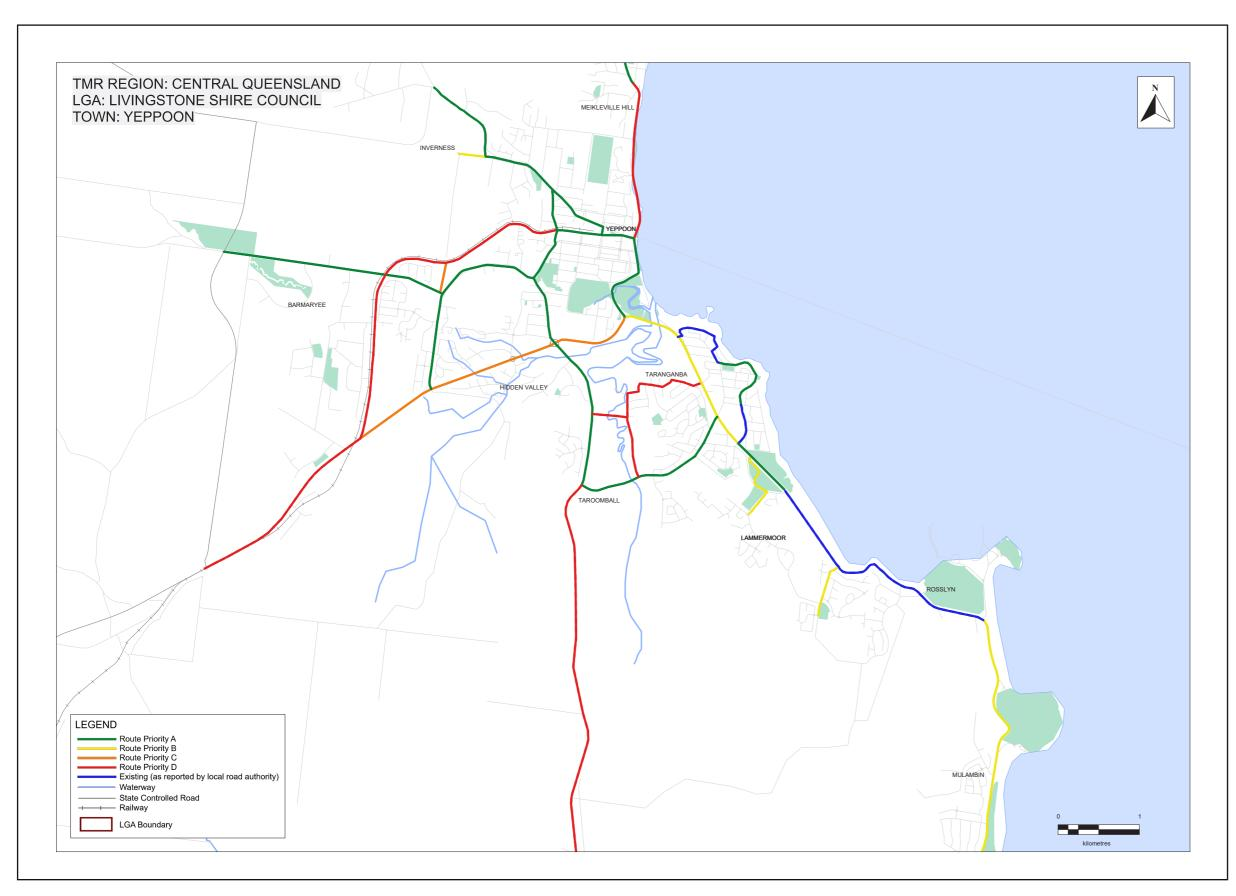
Priority Route Map 3

Central Queensland Principal Cycle Network

The routes shown are indicative and exist to guide further planning that will determine the precise routes and design of cycle facilities.



Livingstone Shire Council – Yeppoon



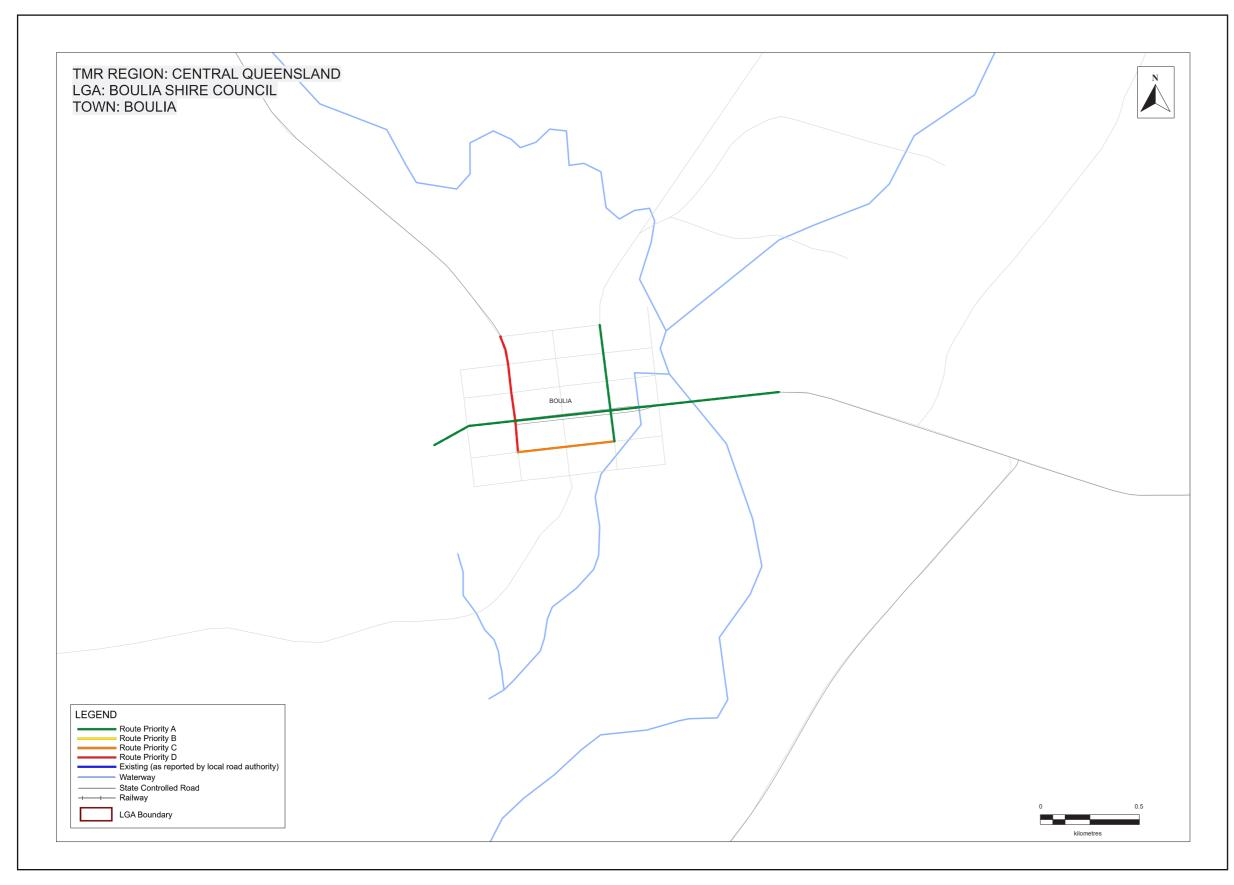
Priority Route Map 4

Central Queensland Principal Cycle Network

The routes shown are indicative and exist to guide further planning that will determine the precise routes and design of cycle facilities.



Boulia Shire Council - Boulia



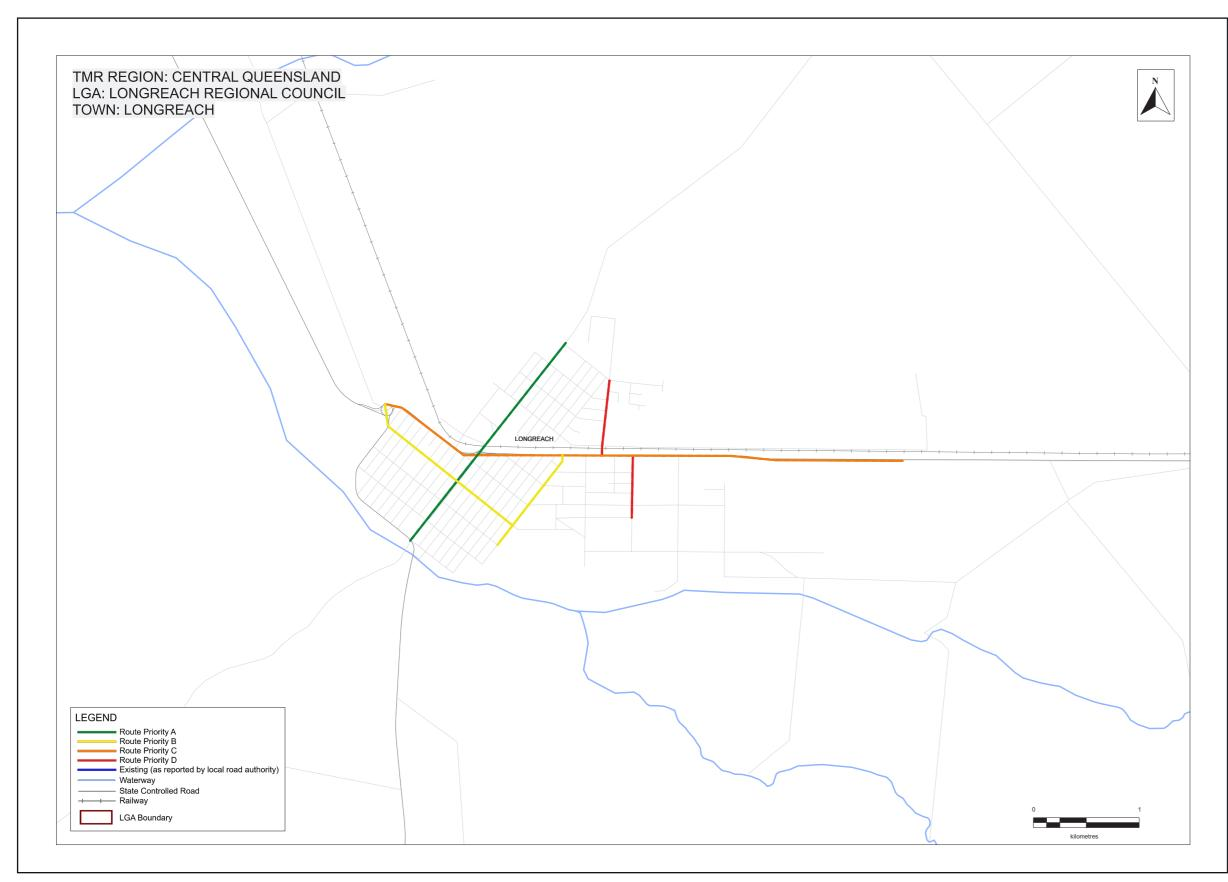
Priority Route Map 5

Central Queensland Principal Cycle Network

The routes shown are indicative and exist to guide further planning that will determine the precise routes and design of cycle facilities.



Longreach Regional Council – Longreach



Priority Route Map 6

Central Queensland Principal Cycle Network

The routes shown are indicative and exist to guide further planning that will determine the precise routes and design of cycle facilities.



Barcaldine Regional Council – Aramac



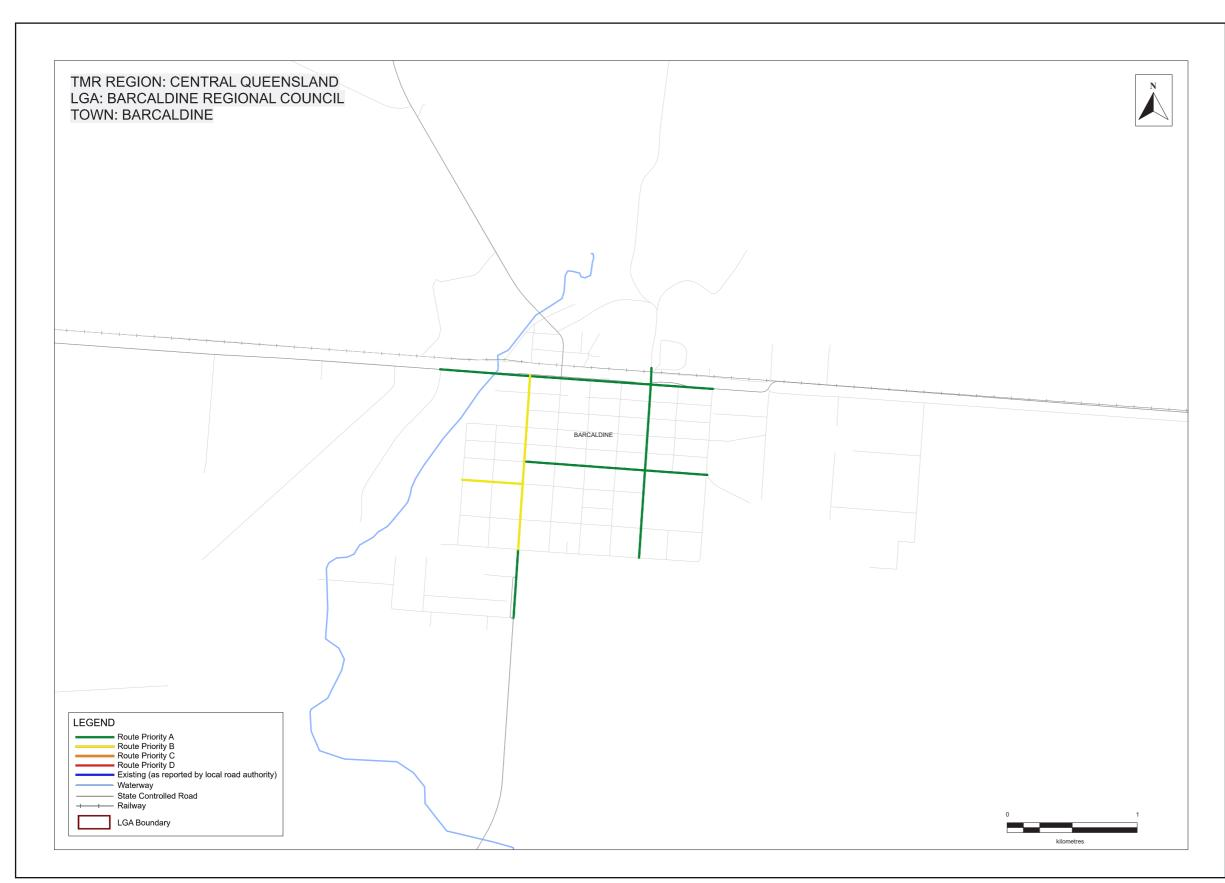
Priority Route Map 7

Central Queensland Principal Cycle Network

The routes shown are indicative and exist to guide further planning that will determine the precise routes and design of cycle facilities.



Barcaldine Regional Council – Barcaldine



Priority Route Map 8

Central Queensland Principal Cycle Network

The routes shown are indicative and exist to guide further planning that will determine the precise routes and design of cycle facilities.



Barcaldine Regional Council – Alpha



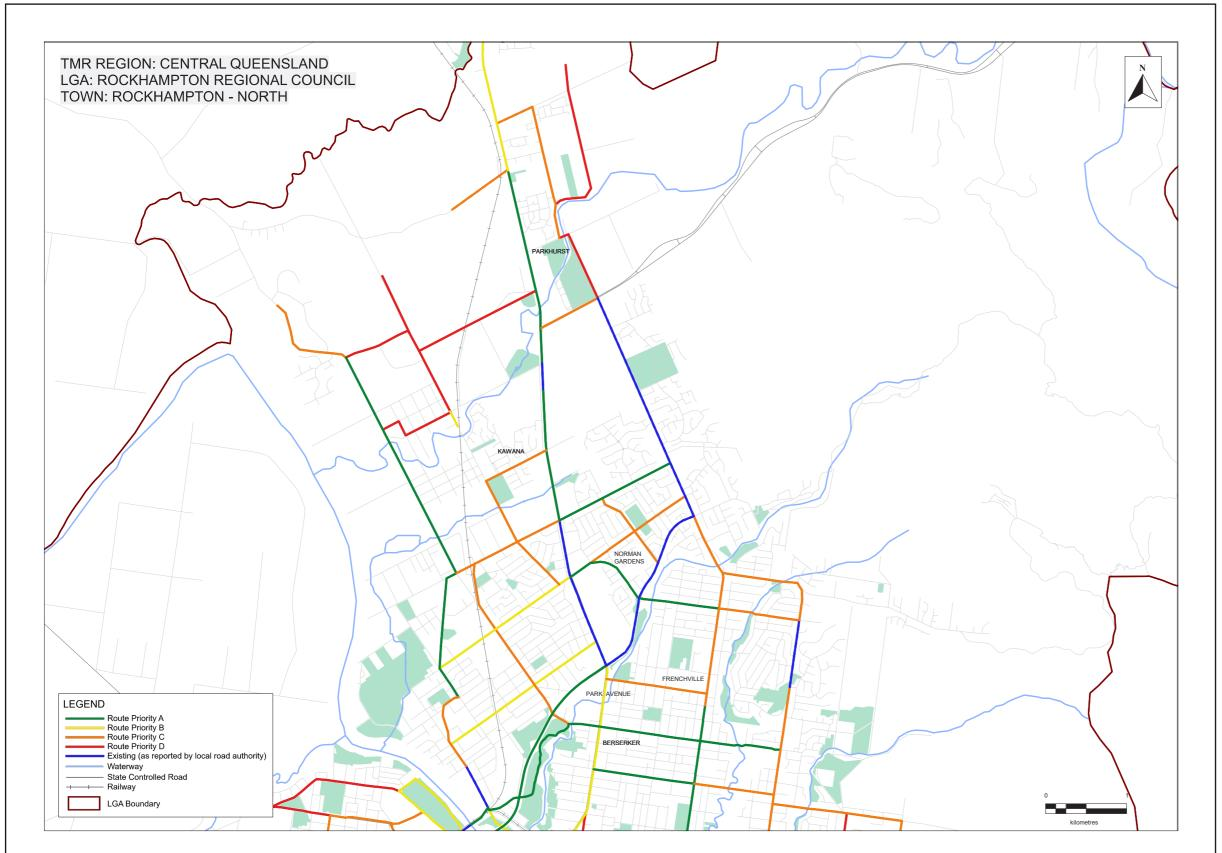
Priority Route Map 9

Central Queensland Principal Cycle Network

The routes shown are indicative and exist to guide further planning that will determine the precise routes and design of cycle facilities.



Rockhampton Regional Council – Rockhampton North



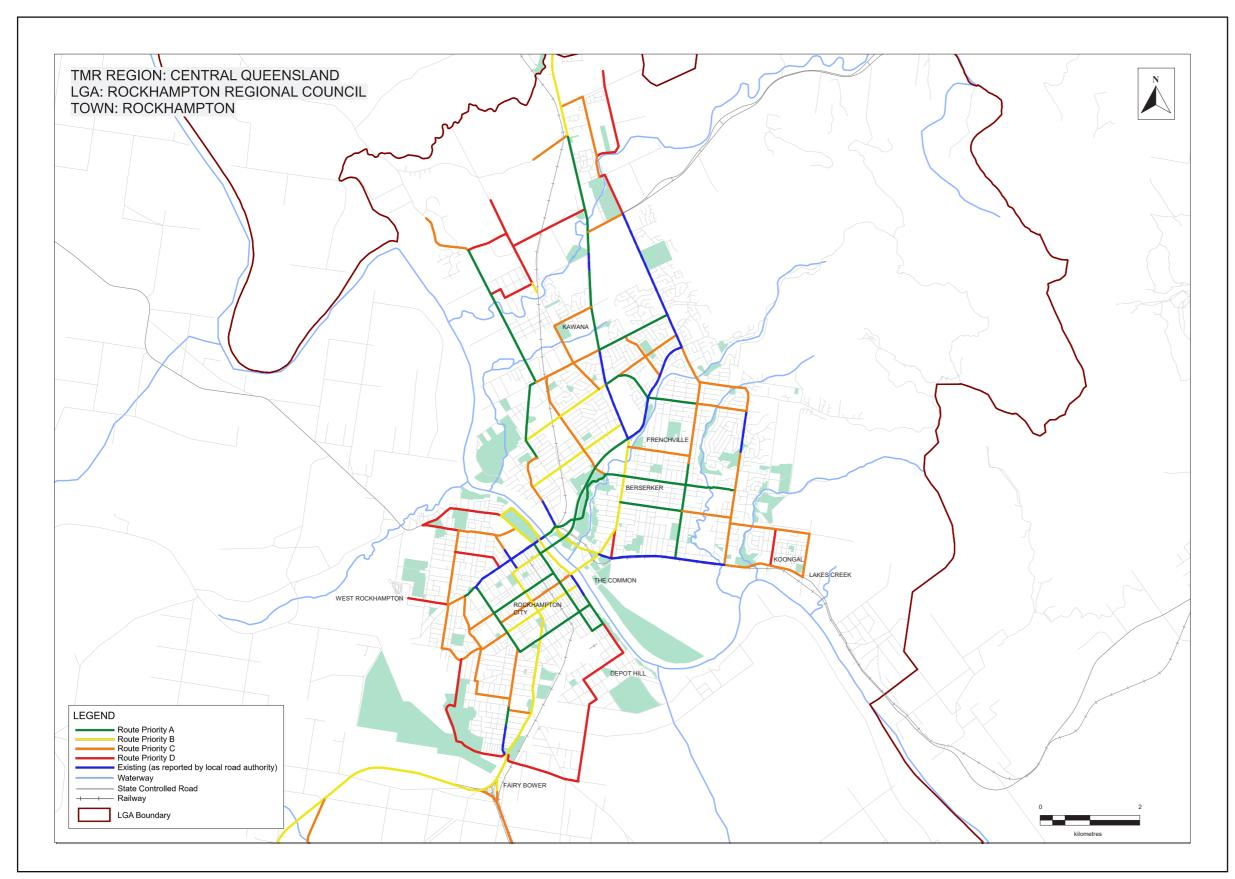
Priority Route Map 10

Central Queensland Principal Cycle Network

The routes shown are indicative and exist to guide further planning that will determine the precise routes and design of cycle facilities.



Rockhampton Regional Council – Rockhampton



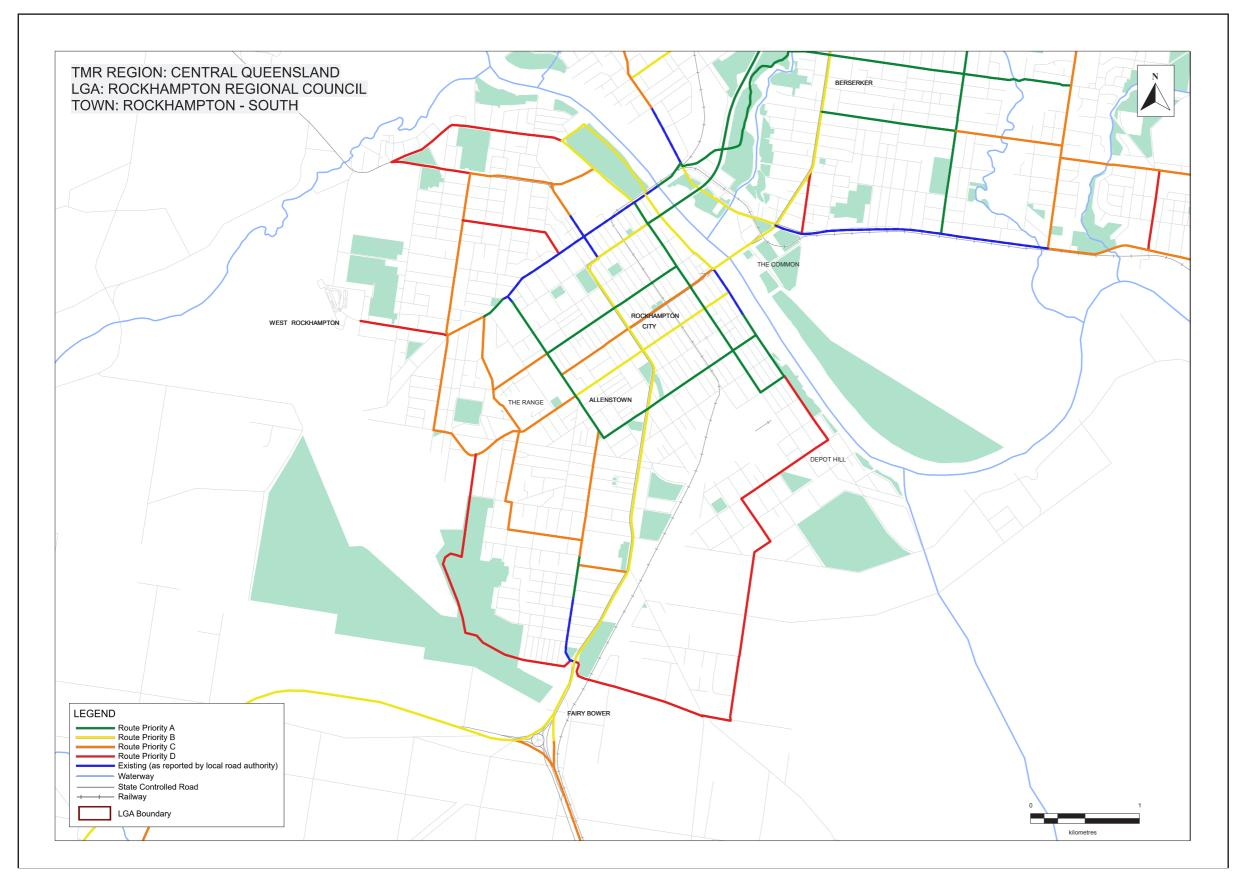
Priority Route Map 11

Central Queensland Principal Cycle Network

The routes shown are indicative and exist to guide further planning that will determine the precise routes and design of cycle facilities.



Rockhampton Regional Council – Rockhampton South



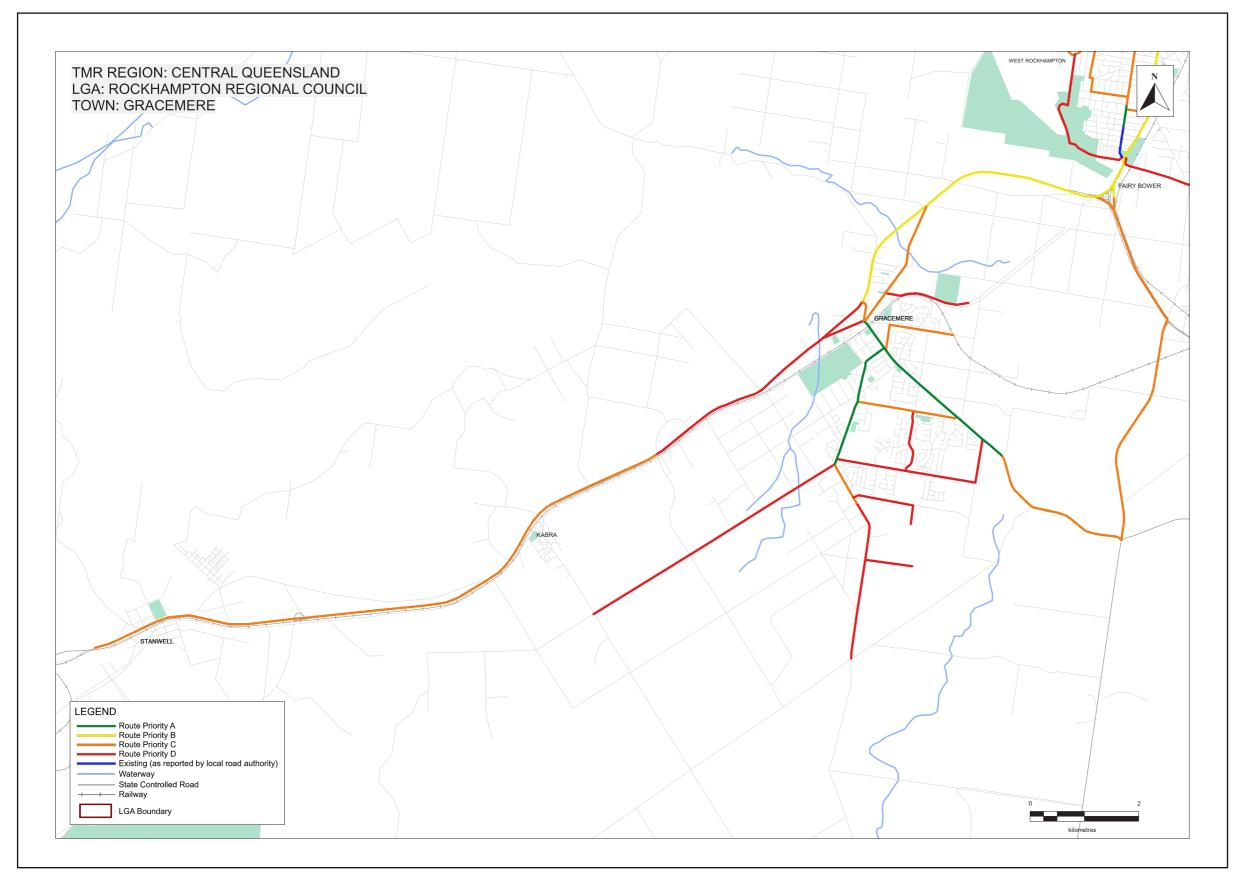
Priority Route Map 12

Central Queensland Principal Cycle Network

The routes shown are indicative and exist to guide further planning that will determine the precise routes and design of cycle facilities.



Rockhampton Regional Council – Gracemere



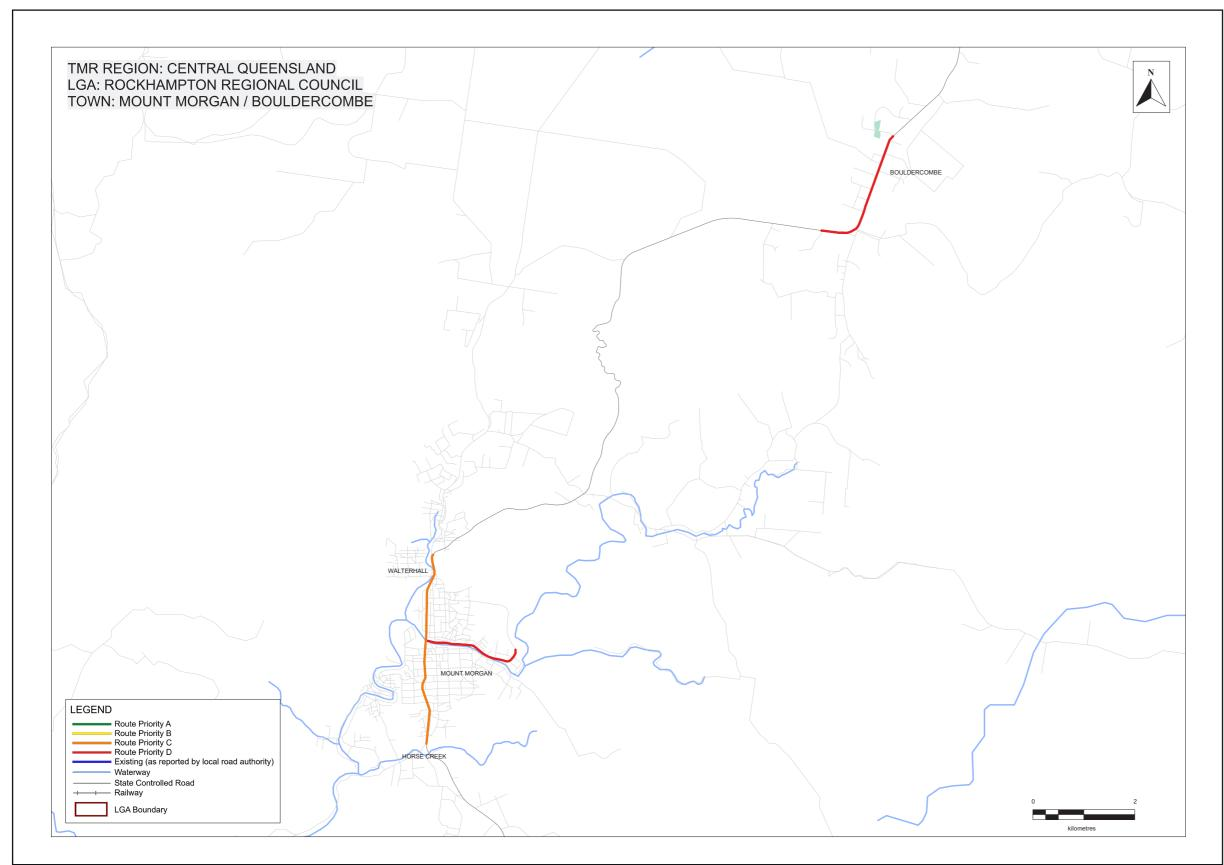
Priority Route Map 13

Central Queensland Principal Cycle Network

The routes shown are indicative and exist to guide further planning that will determine the precise routes and design of cycle facilities.



Rockhampton Regional Council – Mount Morgan/Bouldercombe



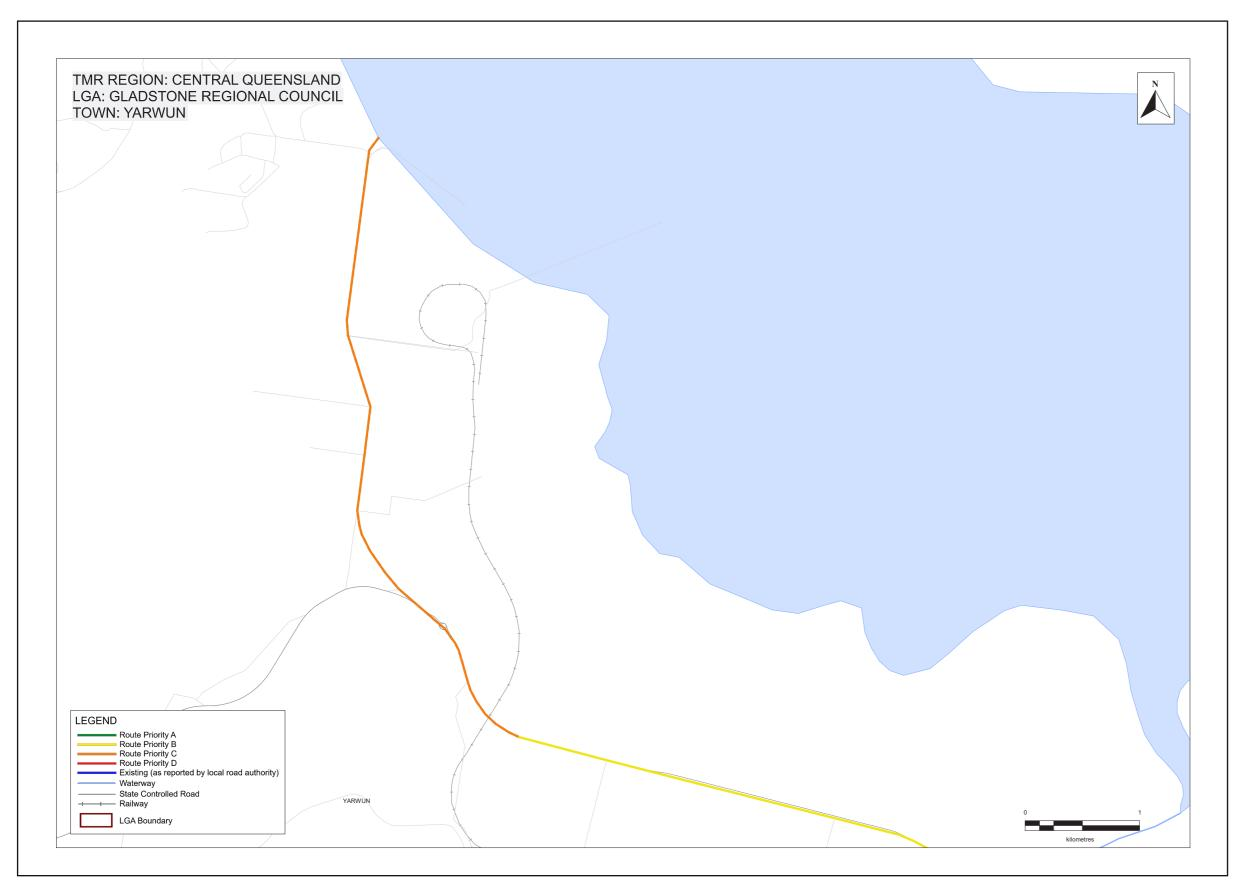
Priority Route Map 14

Central Queensland Principal Cycle Network

The routes shown are indicative and exist to guide further planning that will determine the precise routes and design of cycle facilities.



Gladstone Regional Council – Yarwun



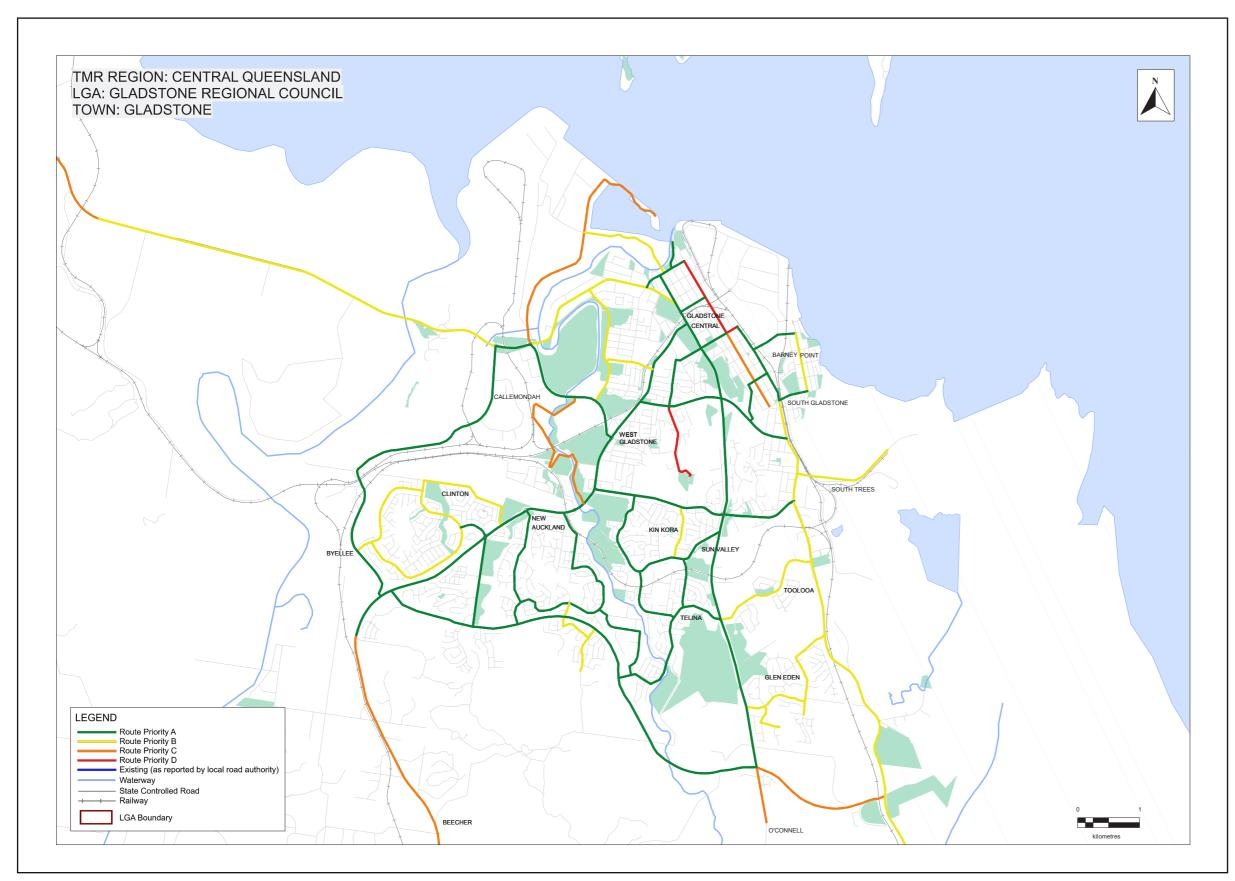
Priority Route Map 15

Central Queensland Principal Cycle Network

The routes shown are indicative and exist to guide further planning that will determine the precise routes and design of cycle facilities.



Gladstone Regional Council – Gladstone



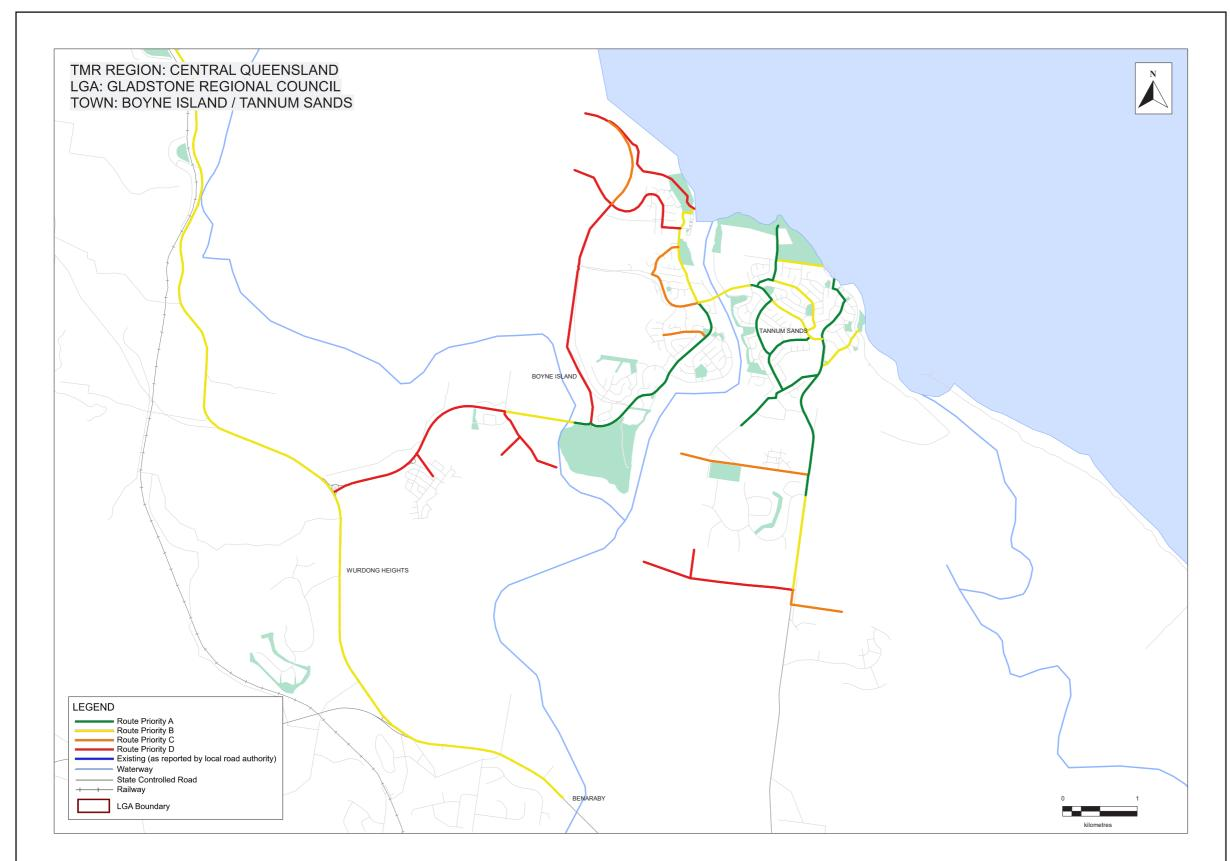
Priority Route Map 16

Central Queensland Principal Cycle Network

The routes shown are indicative and exist to guide further planning that will determine the precise routes and design of cycle facilities.



Gladstone Regional Council – Boyne Island/Tannum Sands



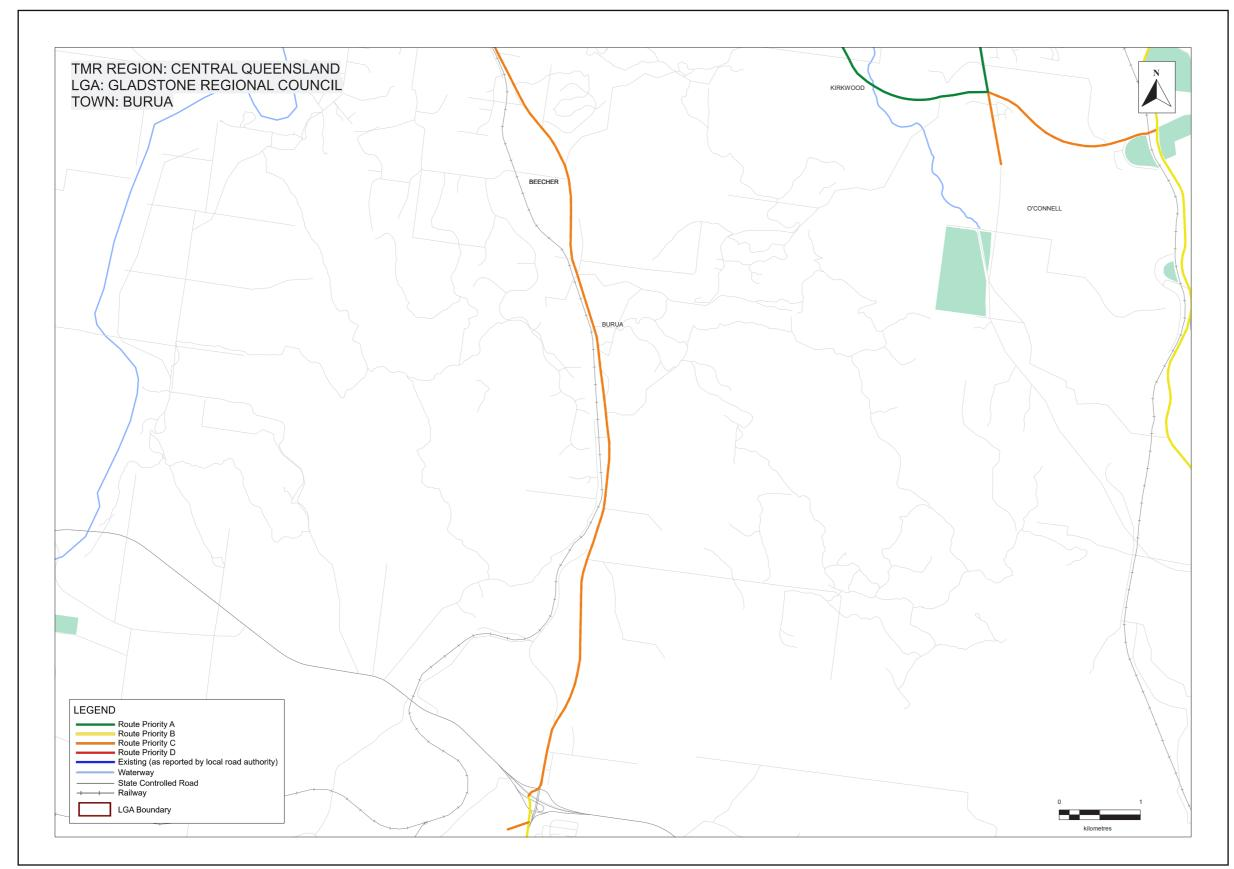
Priority Route Map 17

Central Queensland Principal Cycle Network

The routes shown are indicative and exist to guide further planning that will determine the precise routes and design of cycle facilities.



Gladstone Regional Council – Burua



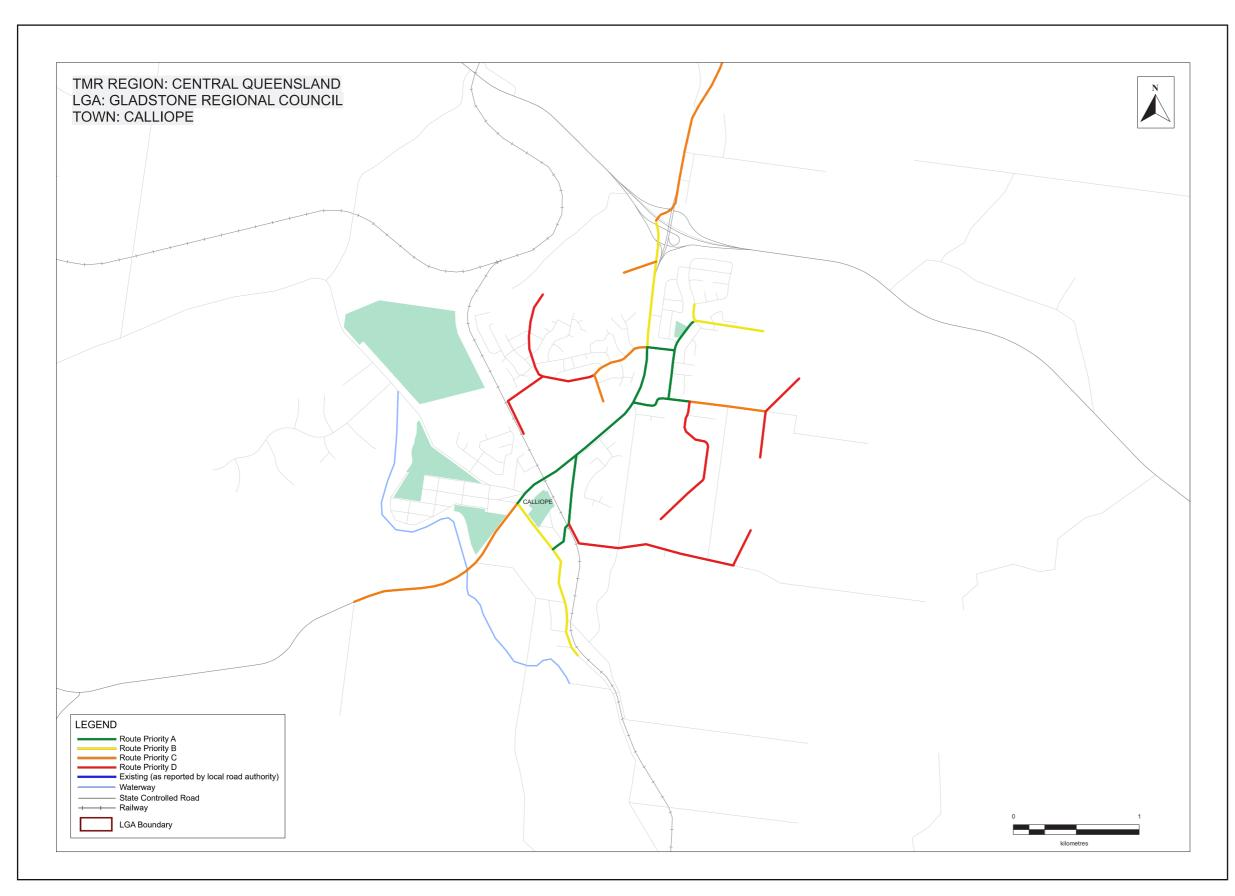
Priority Route Map 18

Central Queensland Principal Cycle Network

The routes shown are indicative and exist to guide further planning that will determine the precise routes and design of cycle facilities.



Gladstone Regional Council – Calliope



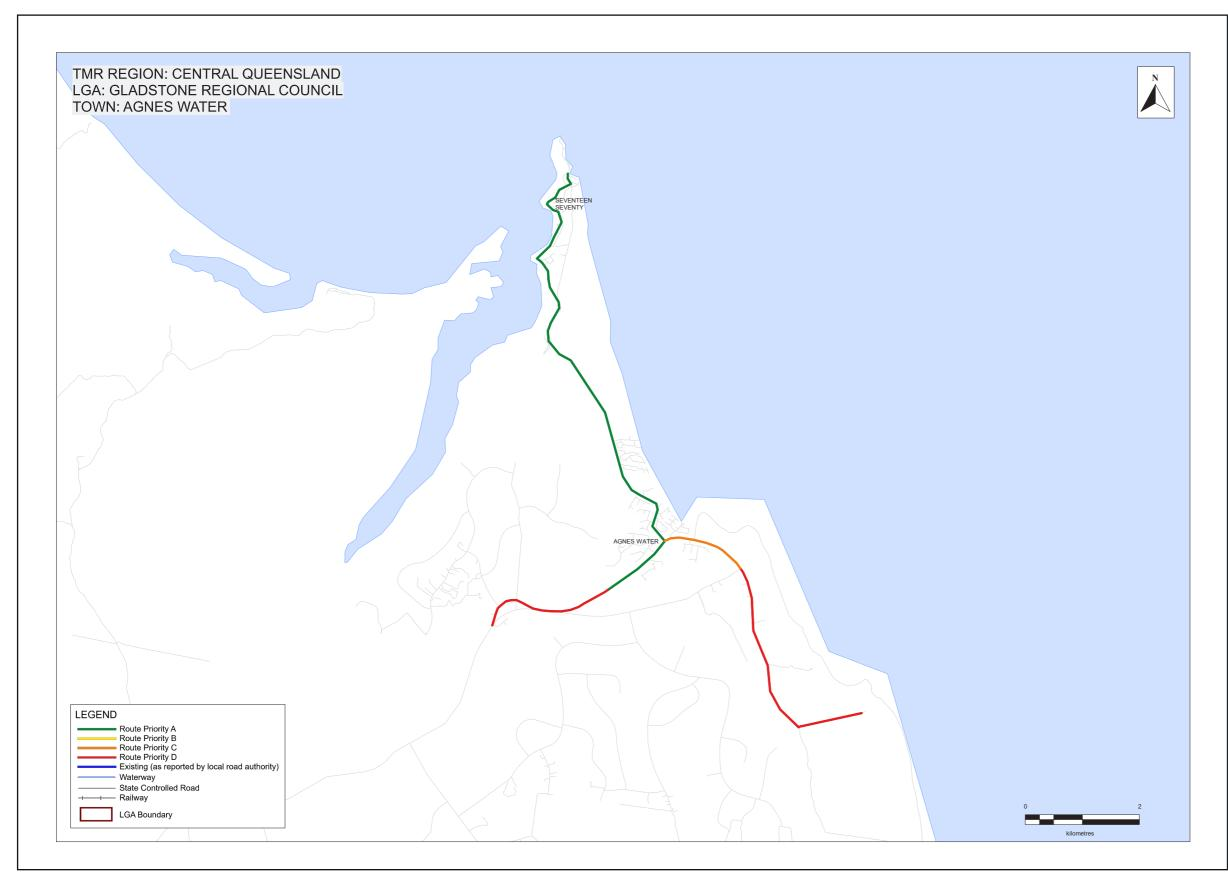
Priority Route Map 19

Central Queensland Principal Cycle Network

The routes shown are indicative and exist to guide further planning that will determine the precise routes and design of cycle facilities.



Gladstone Regional Council – Agnes Water



Priority Route Map 20

Central Queensland Principal Cycle Network

The routes shown are indicative and exist to guide further planning that will determine the precise routes and design of cycle facilities.



Central Highlands Regional Council – Capella



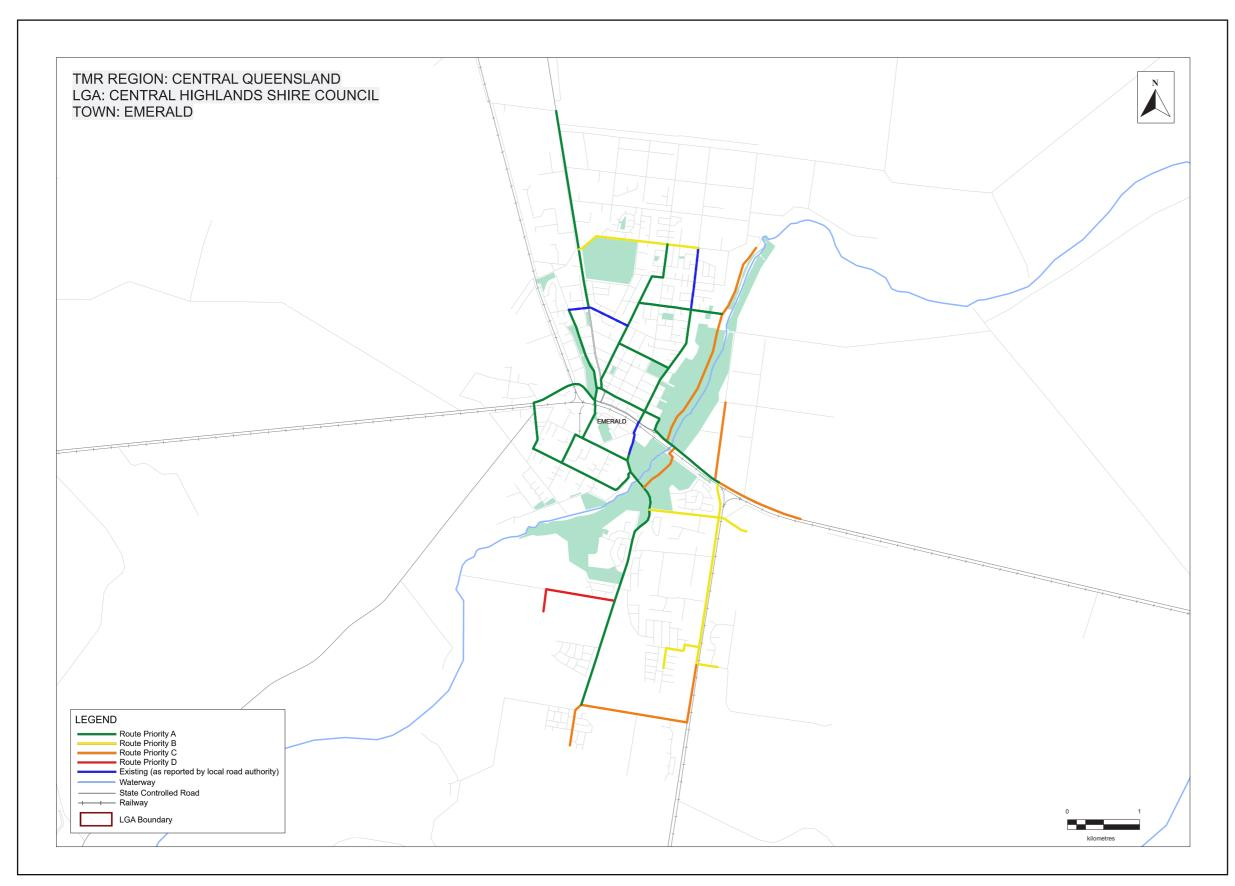
Priority Route Map 21

Central Queensland Principal Cycle Network

The routes shown are indicative and exist to guide further planning that will determine the precise routes and design of cycle facilities.



Central Highlands Regional Council – Emerald



Priority Route Map 22

Central Queensland Principal Cycle Network

The routes shown are indicative and exist to guide further planning that will determine the precise routes and design of cycle facilities.



Central Highlands Regional Council – Blackwater



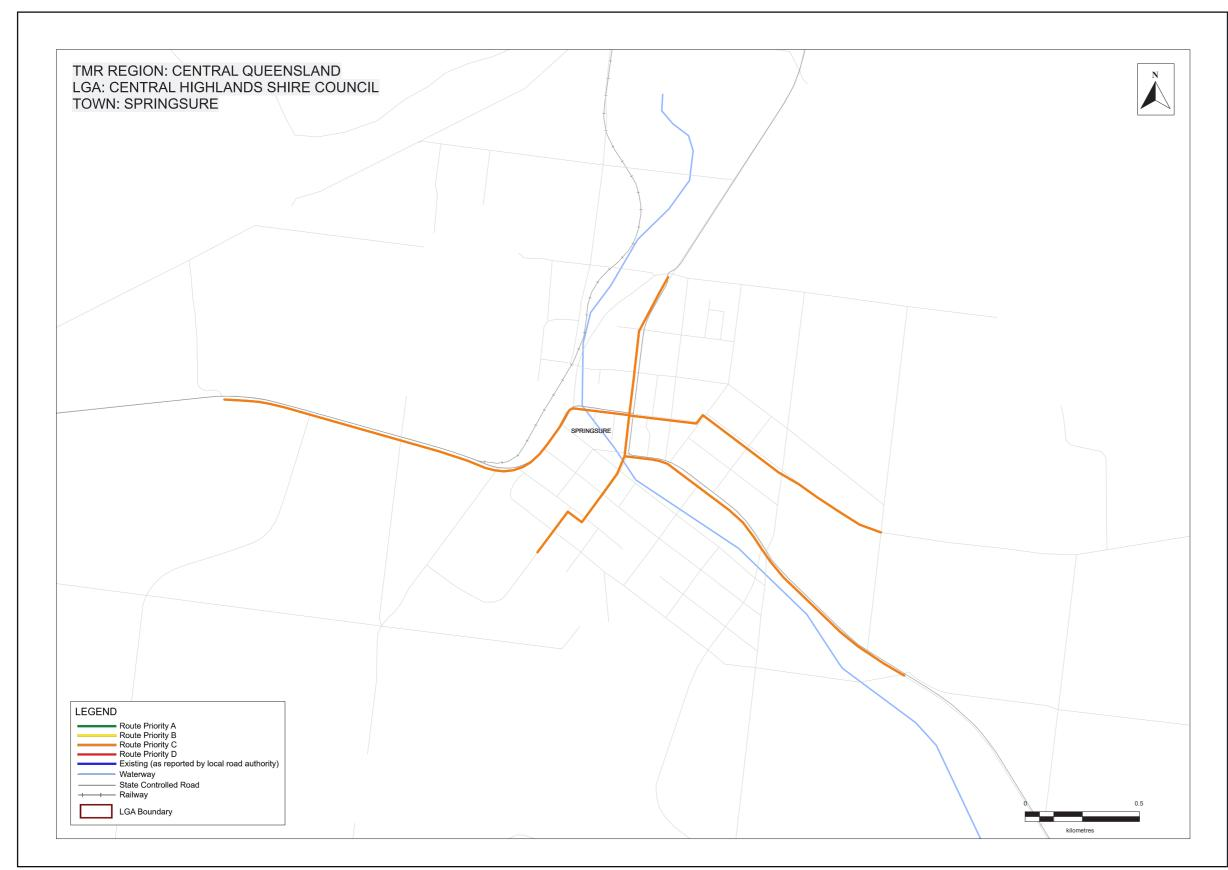
Priority Route Map 23

Central Queensland Principal Cycle Network

The routes shown are indicative and exist to guide further planning that will determine the precise routes and design of cycle facilities.



Central Highlands Regional Council – Springsure



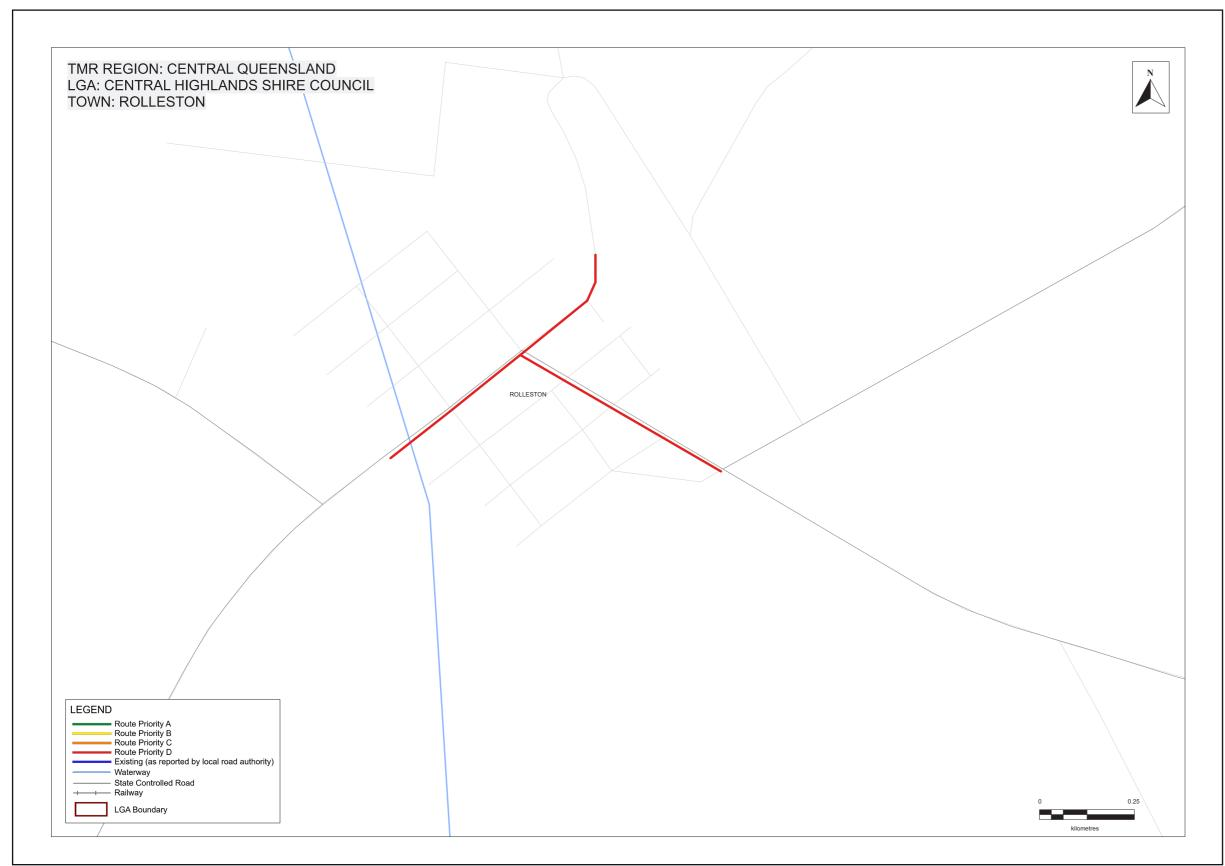
Priority Route Map 24

Central Queensland Principal Cycle Network

The routes shown are indicative and exist to guide further planning that will determine the precise routes and design of cycle facilities.



Central Highlands Regional Council – Rolleston



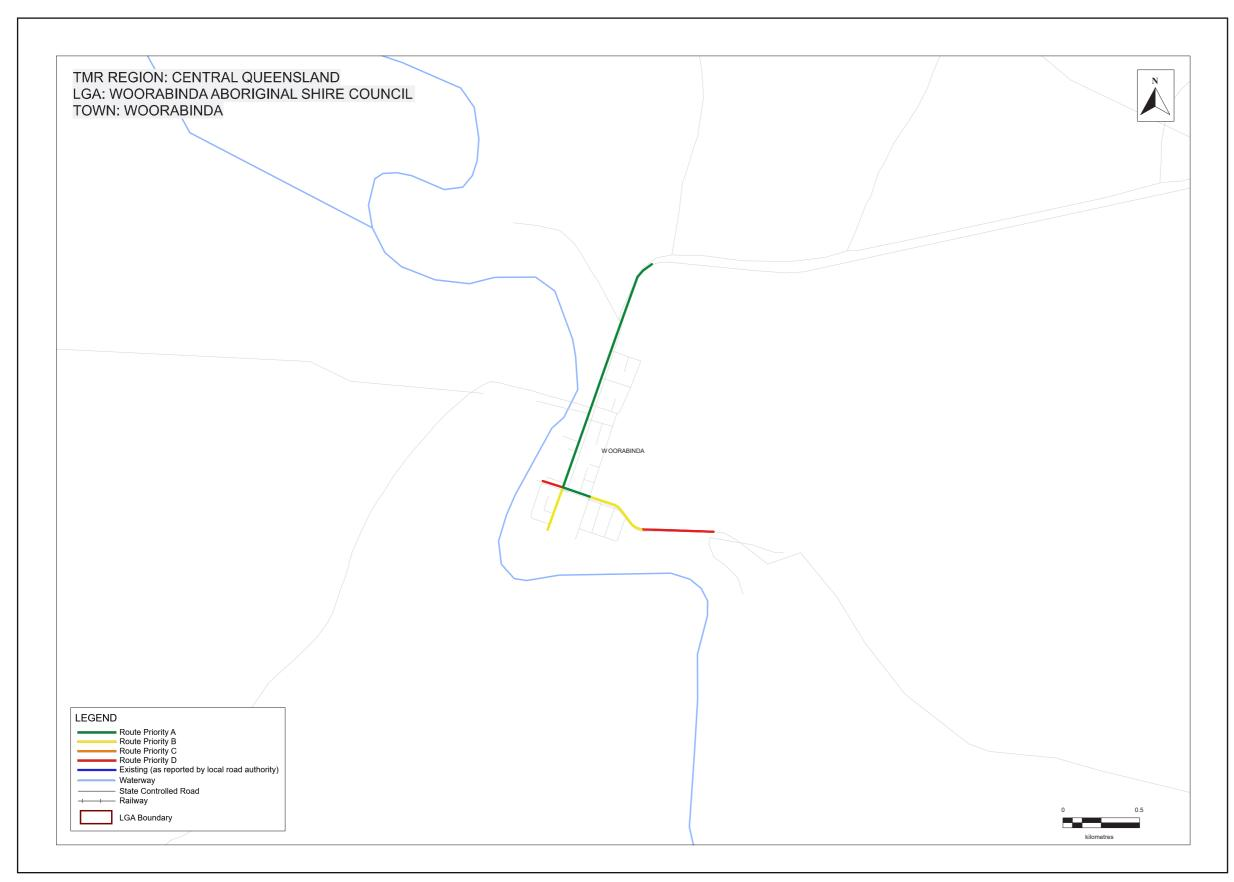
Priority Route Map 25

Central Queensland Principal Cycle Network

The routes shown are indicative and exist to guide further planning that will determine the precise routes and design of cycle facilities.



Woorabinda Aboriginal Shire Council – Woorabinda



Priority Route Map 26

Central Queensland Principal Cycle Network

The routes shown are indicative and exist to guide further planning that will determine the precise routes and design of cycle facilities.



Blackall-Tambo Regional Council - Blackall



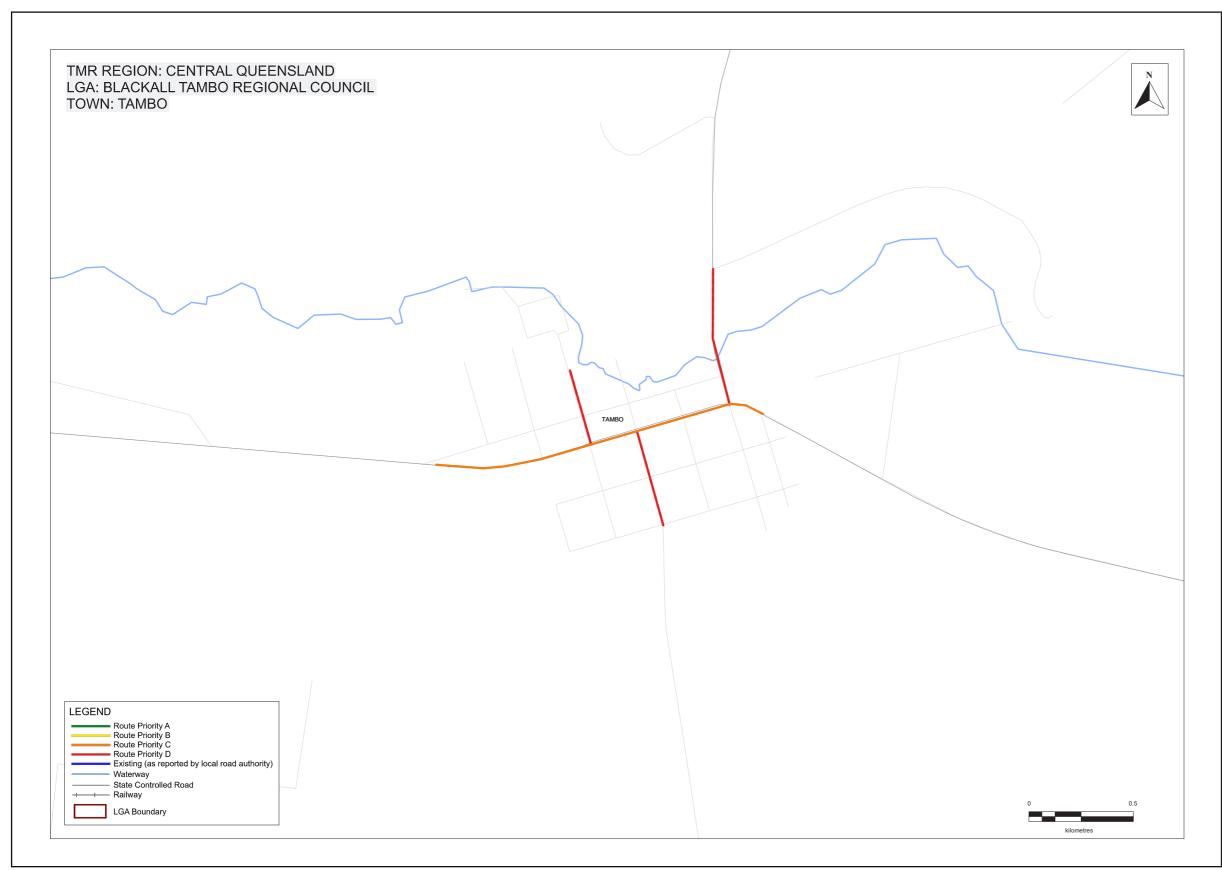
Priority Route Map 27

Central Queensland Principal Cycle Network

The routes shown are indicative and exist to guide further planning that will determine the precise routes and design of cycle facilities.



Blackall–Tambo Regional Council – Tambo



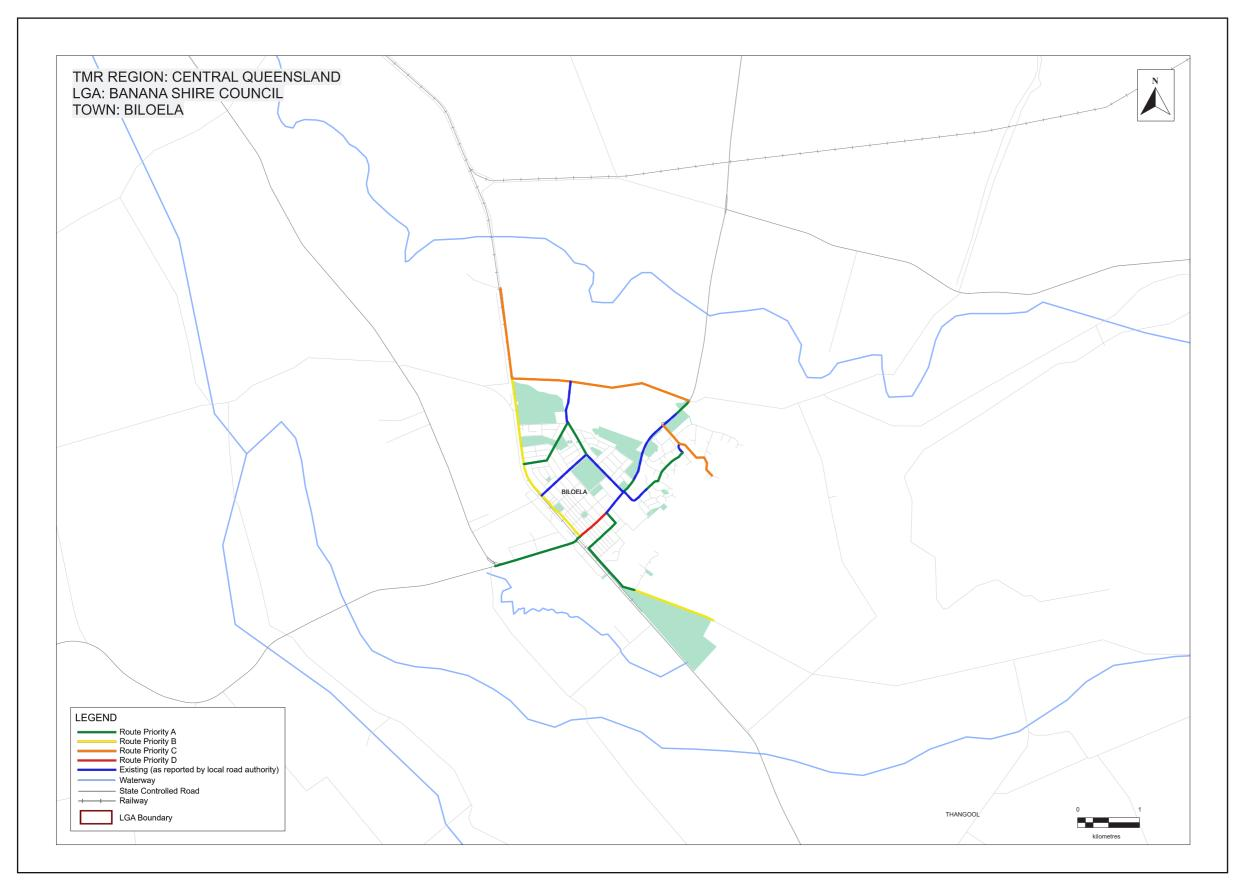
Priority Route Map 28

Central Queensland Principal Cycle Network

The routes shown are indicative and exist to guide further planning that will determine the precise routes and design of cycle facilities.



Banana Shire Council - Biloela



Priority Route Map 29

Central Queensland Principal Cycle Network

The routes shown are indicative and exist to guide further planning that will determine the precise routes and design of cycle facilities.



Banana Shire Council - Moura



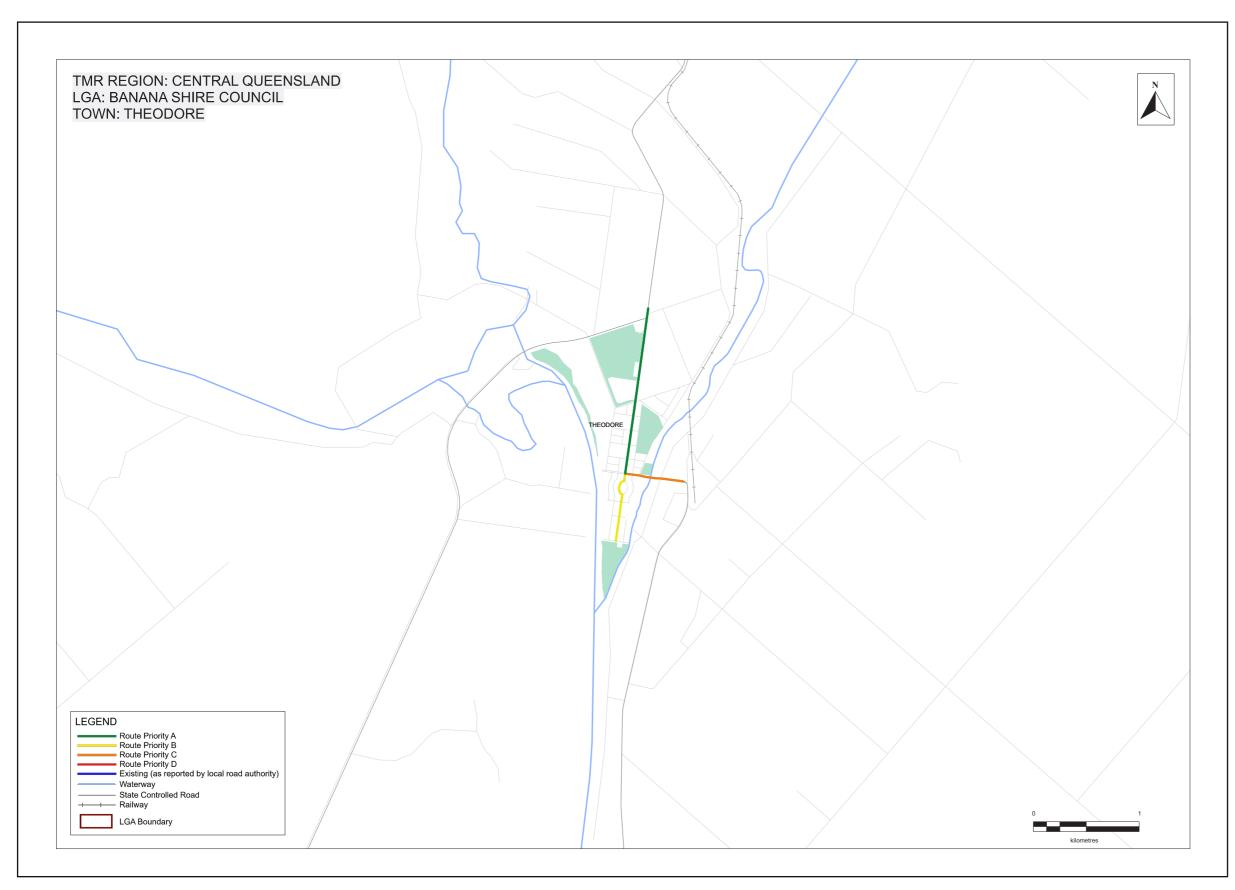
Priority Route Map 30

Central Queensland Principal Cycle Network

The routes shown are indicative and exist to guide further planning that will determine the precise routes and design of cycle facilities.



Banana Shire Council – Theodore



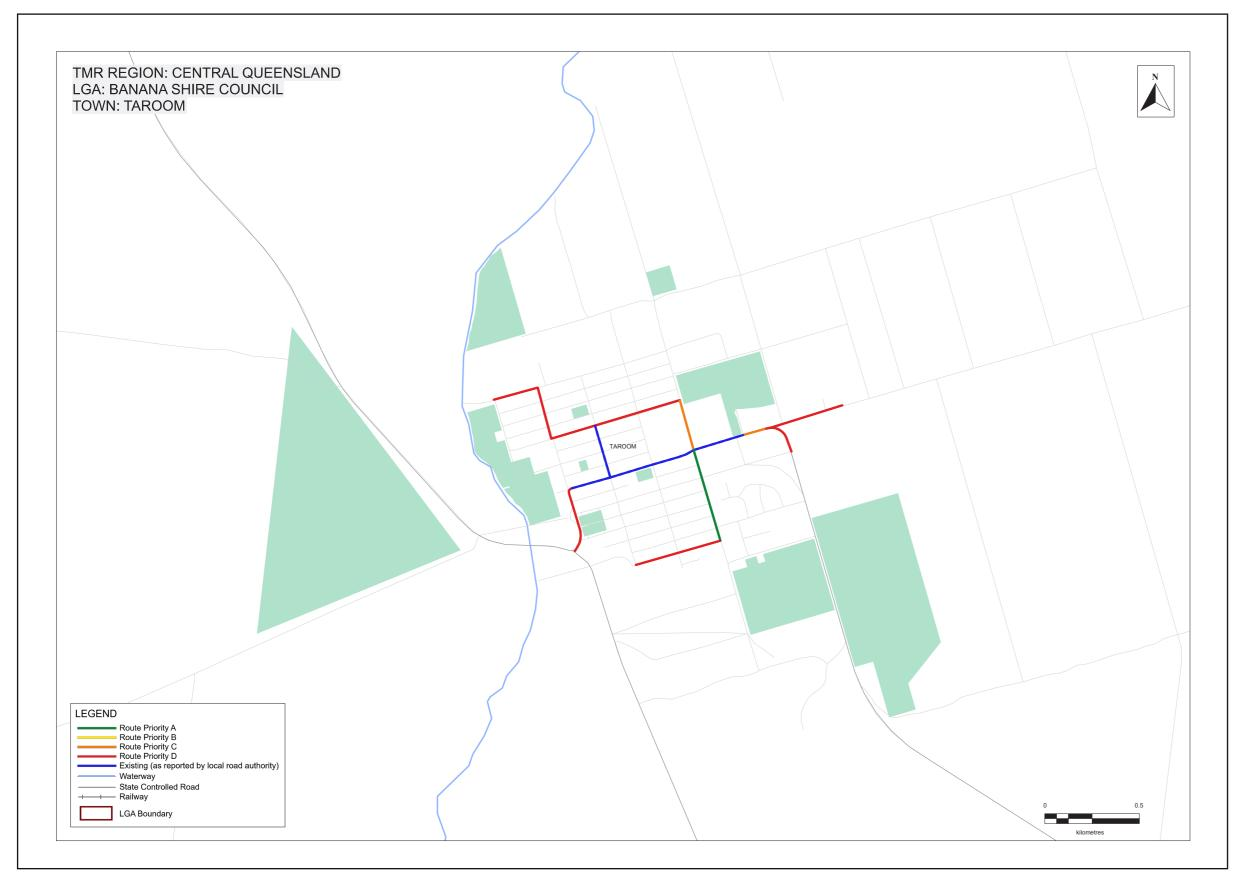
Priority Route Map 31

Central Queensland Principal Cycle Network

The routes shown are indicative and exist to guide further planning that will determine the precise routes and design of cycle facilities.



Banana Shire Council - Taroom



Priority Route Map 32

Central Queensland Principal Cycle Network

The routes shown are indicative and exist to guide further planning that will determine the precise routes and design of cycle facilities.

